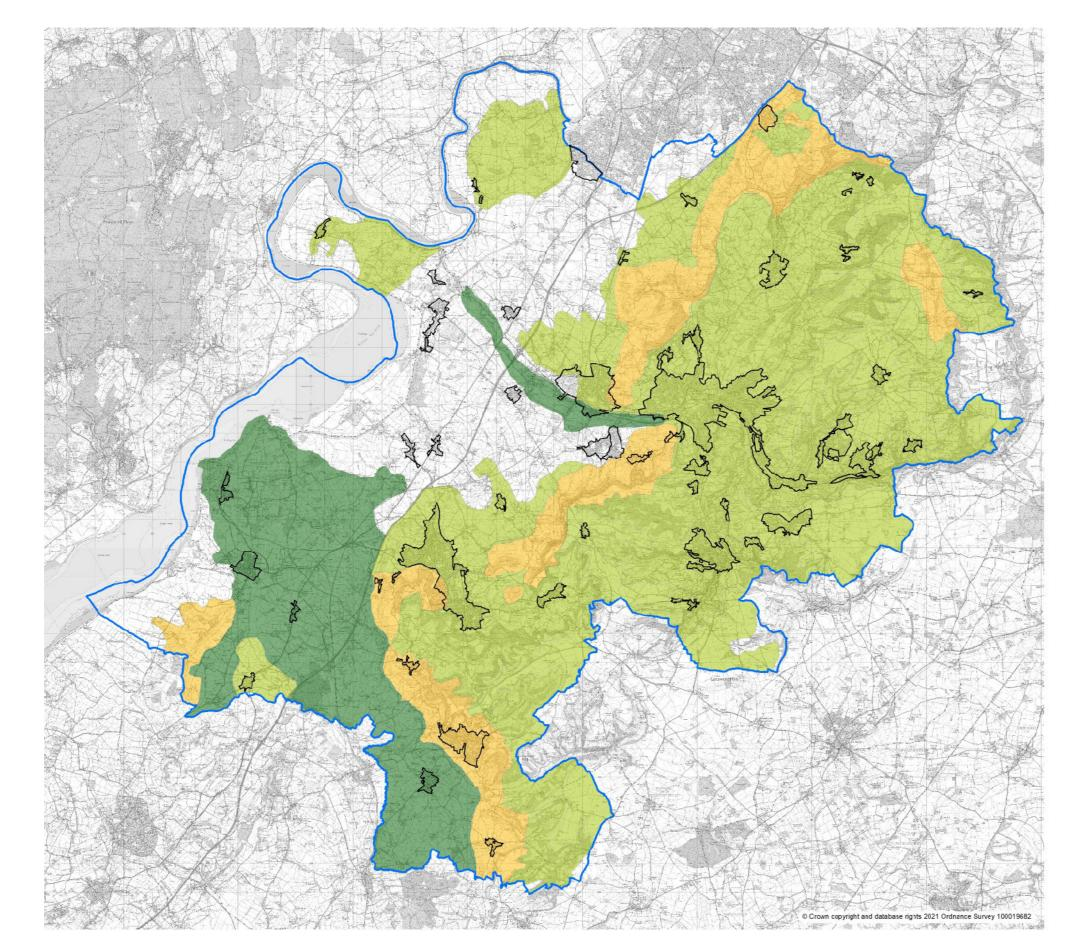
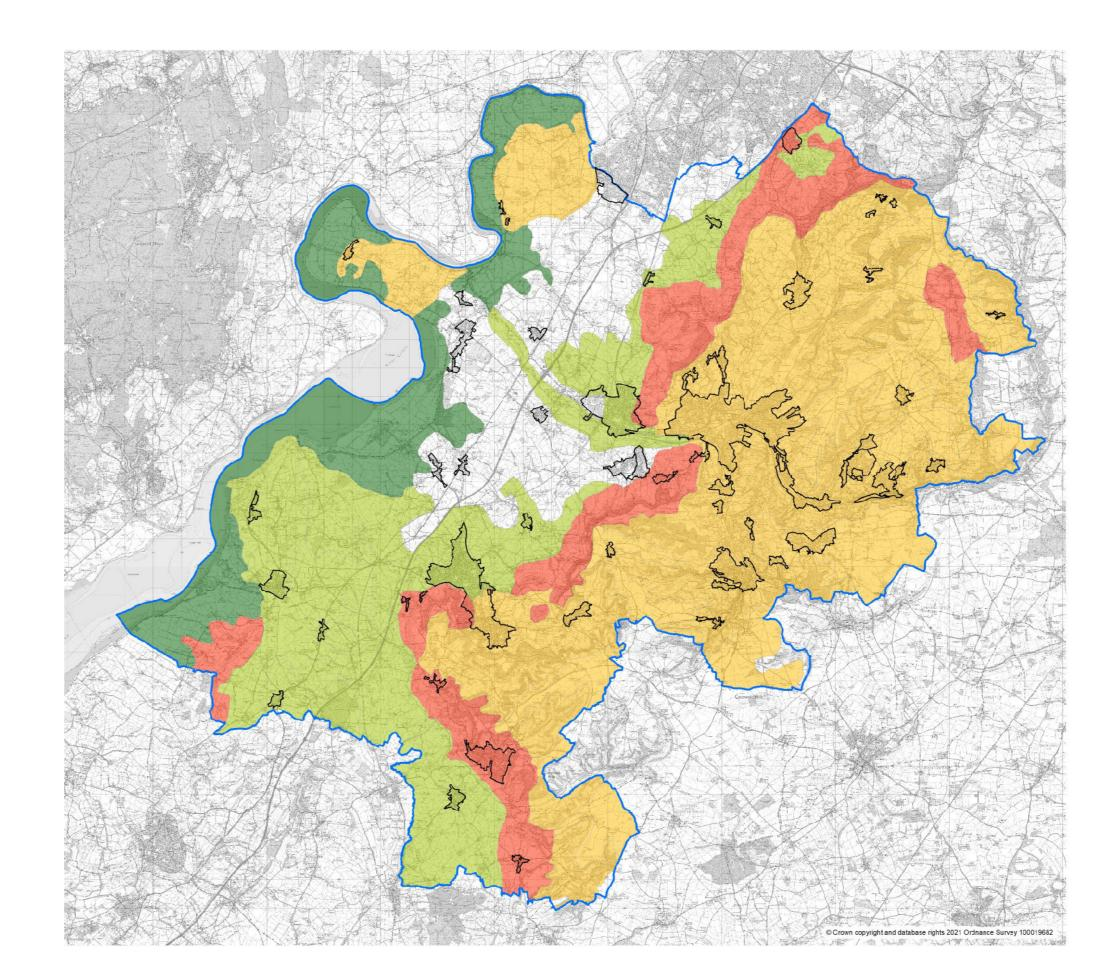
Stroud District | Local Plan Review Submission Policies Map E: Landscape sensitivity to solar and wind renewable energy development October 2021 Stroud District (CP3) Settlement Development Limits Landscape sensitivity to solar and wind renewable energy development (ES2) Sensitivity colour scale: Low-Medium (L-M) Medium-High (M-H) High (H)

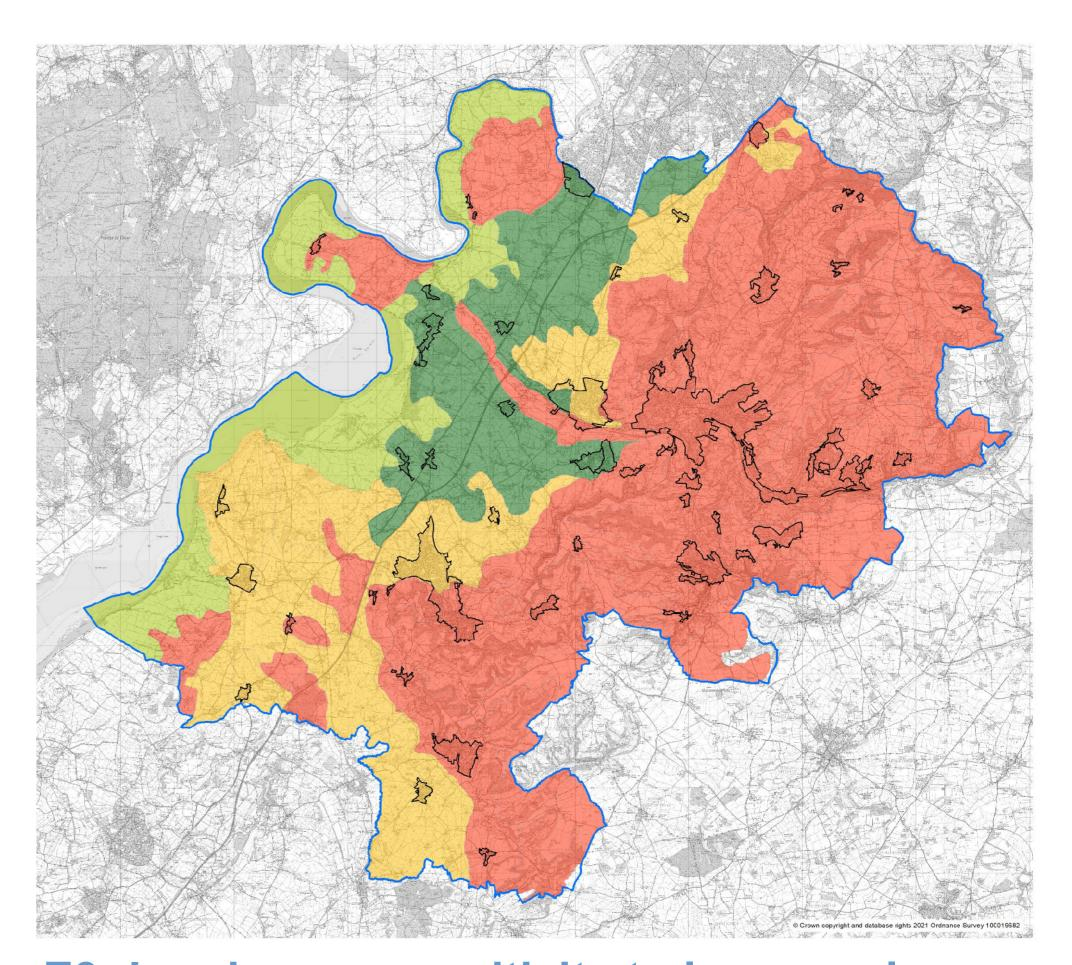
© Crown copyright and database rights 2021 Ordnance Survey 100019682



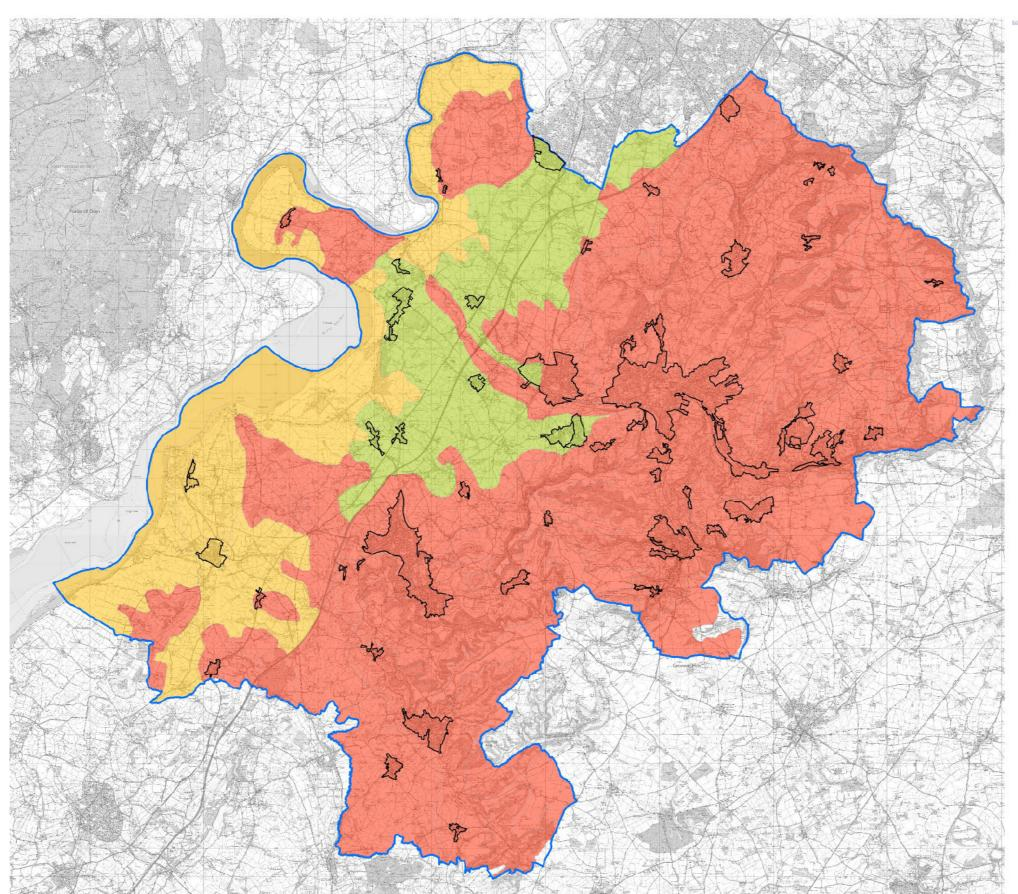
E1: Landscape sensitivity to small scale solar energy development



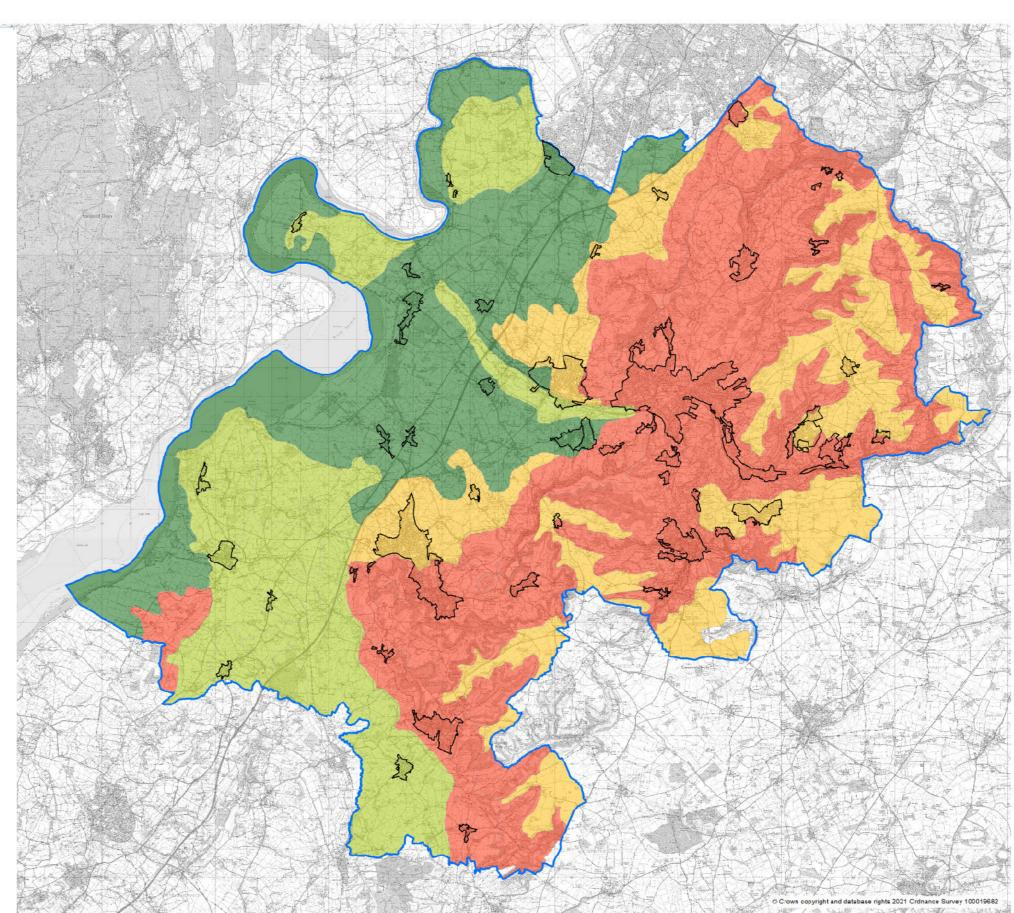
E2: Landscape sensitivity to medium scale solar energy development



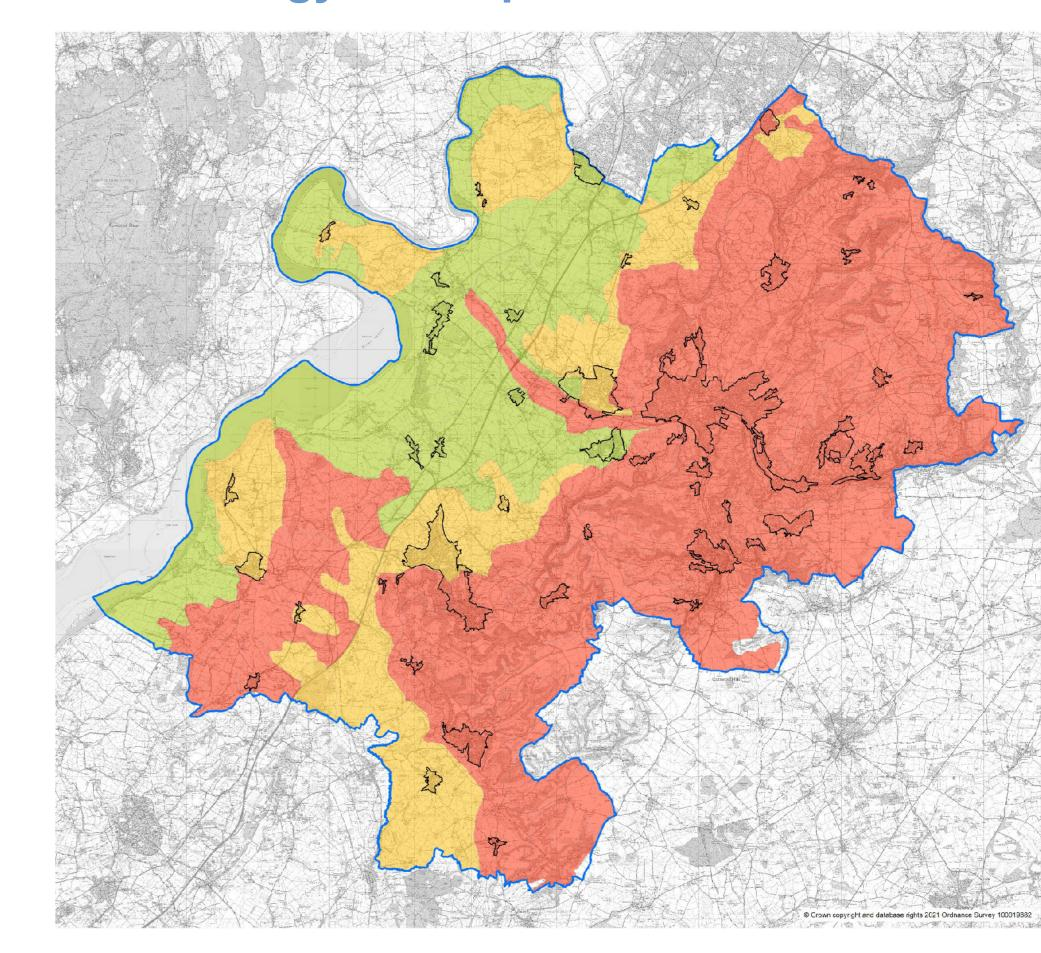
E3: Landscape sensitivity to large scale solar energy development



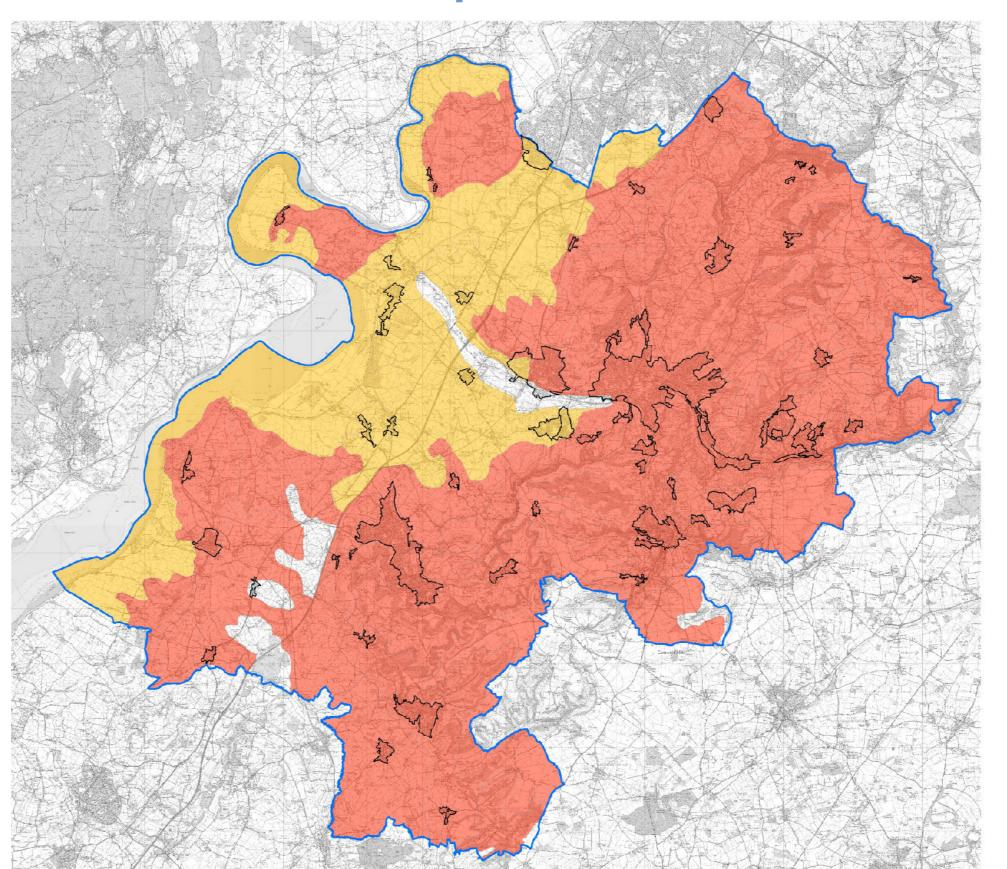
E4: Landscape sensitivity to very large scale solar energy development



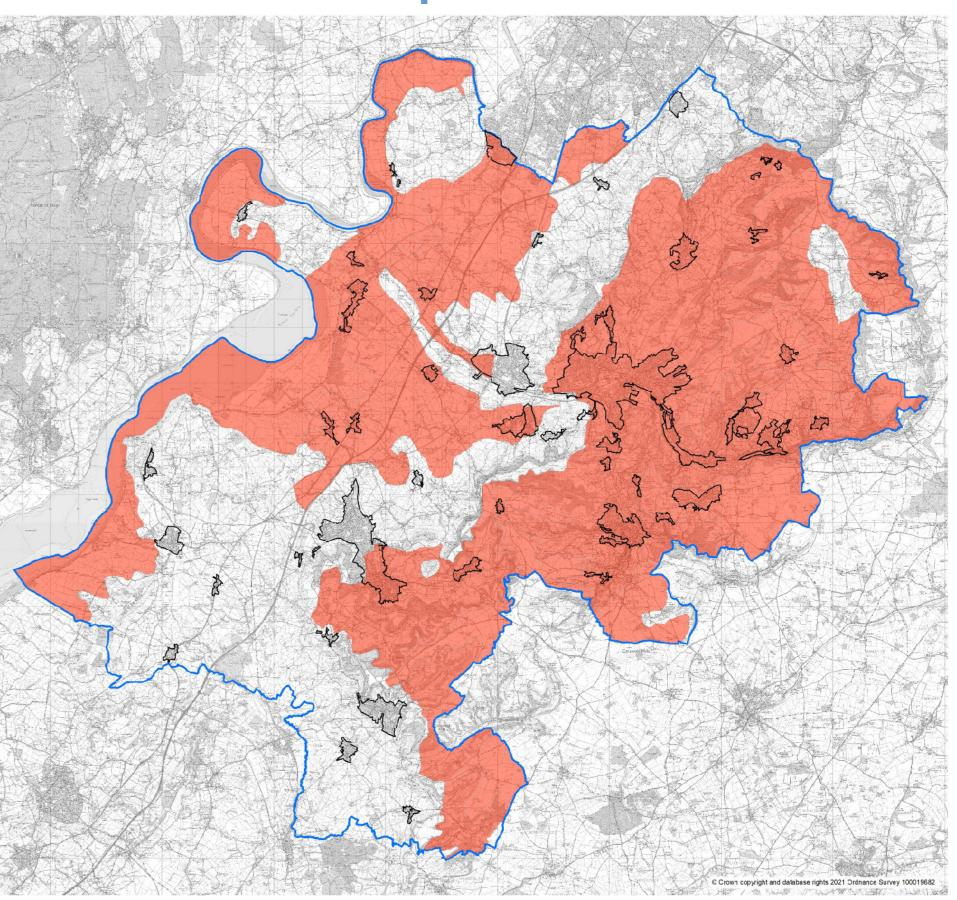
E5: Landscape sensitivity to small scale wind turbine development



E6: Landscape sensitivity to medium scale wind turbine development



E5: Landscape sensitivity to large scale wind turbine development



E6: Landscape sensitivity to very large scale wind turbine development

www.stroud.gov.uk/localplanreview



